# Mack-Blackwell Transportation Center

October 2014-September 2015



## **MBTC STAFF**

Heather Nachtmann, Ph.D. Director

Kevin D. Hall, Ph.D., P.E. Executive Director

Amy M. Shell, M.S. Center Coordinator

Stacy G. Williams, Ph.D., P.E. CTTP Director

Frances Griffith, M.S. CTTP Associate Director

Roselie Conley CTTP Research Technologist

Mary Fleck
CTTP Instructor

Diane Allen
CTTP Administrative Specialist III

Najma Alam, M.S. CTTP Online Products Specialist

## **CONTACT INFO**

4190 Bell Engineering Center University of Arkansas Fayetteville, Arkansas 72701

Phone: 479.575.6021 Email: mbtc@uark.edu



## **MBTC ADVISORY BOARD**

Mr. Harold D. Beaver, P.E.

District Engineer - Retired, Arkansas State Highway and Transportation Department

Mr. Scott Bennett, P.E.

Director, Arkansas State Highway and Transportation Department

Ms. Rebecca Brewster

President and Chief Operating Officer, American Transportation Research Institute

Mr. Jack E. Buffington, P.E., RADM, USN (Ret.) Director - Retired, MBTC, University of Arkansas

Rear Admiral Kevin Cook

Commander, Eighth Coast Guard District, U.S. Coast Guard

Mr. Dan Flowers, P.E.

Director - Retired, Arkansas State Highway and Transportation Department

Ms. Ann Gilbert

Executive Director, Arkansas Transit Association

Dr. Randy Hathaway, P.E.

Deputy District Engineer, U.S. Army Corps of Engineers (USACE)

Mr. Gene Higginbotham

Executive Director, Arkansas Waterways Commission

Mr. Gary W. Hunt

Vice President, ABF Freight System, Inc.

Mr. Michael R. Johnson, P.E., RADM, CEC, USN (Ret.) Associate Vice Chancellor for Facilities, University of Arkansas

Mr. Jeff Lillycrop

Technical Director, USACE ERDC Civil Works

Dr. Kenneth Ned Mitchell

Research Civil Engineer, USACE Research and Development Center

Ms. Shannon Samples Newton

President, Arkansas Trucking Association

Ms. Sandra Otto

Division Administrator, USDOT Federal Highway Administration

Dr. Craig Philip

CEO - Retired, Ingram Barge Company

Mr. Paul Revis, P.E.

Executive Director - Retired, Ouachita River Valley Association

Mr. Michael J. Right

Vice President of Public Affairs, American Automobile Association

Ms. Barbara Sisson, P.E., SES Assistant Chief, Army Reserve

Mr. Gary Whicker

Senior Vice President for Engineering Services, J.B. Hunt Transport, Inc.

Cover photo courtesy of AHTD

## MESSAGE FROM MBTC EXECUTIVE DIRECTOR



The Administrator of the Federal Highway Administration (FHWA), Gregory Nadeau, directed the development and administration of an innovation partnership with the states titled "Every Day Counts" (EDC). The goal of the program is to reduce project delivery time and accelerate the rapid deployment of innovative technologies; the theme of "every day counts" reminds all persons in the process that, indeed, we need to make the most of each day. That same spirit is evident at the Mack-Blackwell Transportation Center (MBTC). Our University Transportation Centers, MarTREC and SPTC, sponsor research and education activities in which our faculty and staff teams are working to provide implementable solutions for our most pressing transportation needs. Our workforce development team at CTTP is poised to deliver more training and certification programs in 2015 than in any other year since its inception — by a large margin.

These efforts – and the enthusiasm of our teams – are contagious. *Each day* our researchers move closer to new solutions; *each day* students and working professionals learn more about implementing state-of-the-practice and the state-of-the-art best practices. As you read through MBTC's progress over the past year, I hope that you will catch a glimpse of this driving spirit – that at Mack-Blackwell, indeed, every day counts!

## **TABLE OF CONTENTS**

Message from MBTC Executive Director	1
MBTC Research Projects	2
SPTC Research Projects	3
Center for Training Transportation Professionals	5
Fellowships & Scholarships	6
Student Achievements	7
Dan Flowers Distinguished Lecture Series	8
MBTC Financials	9



## **MBTC RESEARCH PROJECTS**

## **Alkali Silica Reaction Mitigation and Prevention** Measures - Phase I

Micah Hale, Ph.D., P.E. University of Arkansas

interstate median barrier along Interstate 49 (I-49) had rapidly deteriorated. After the initial inspection, a sample was submitted for analysis and found to contain evidence of alkali-silica reaction (ASR). The same constituent materials used in the I-49 barrier wall were also used to cast the pavement. The pavement is beginning to show signs of distress, but it is not as advanced as that of the wall. A petrographic report performed by CTLGroup showed that there were some ASR gel deposits in the pavement. In this project, the research team has instrumented 12 sections of the pavement with a cracking index grid and a port to measure internal relative humidity. The distress level is very similar for all 12 sections. Four sections were left untreated and served as the control sections. Four sections were treated with a 40 percent silane solution, and four sections were treated with 100 percent silane solution. The expansion data show that the silane treated sections are expanding at a slower rate than the control sections.

## Regional Economic Impact Study of the McClellan-**Kerr Arkansas River Navigation System**

Heather Nachtmann, Ph.D. University of Arkansas April 2014 - August 2015

In this project funded by the Arkansas State Highway and Transportation Department, we implemented a multiregional social accounting matrix framework to estimate the economic impacts of the (McClellan-Kerr Arkansas River Navigation System) MKARNS activities on the study regions of Arkansas, Oklahoma, Kansas, Missouri, Texas, and the rest of the United States. We investigated the regional economic impacts of the MKARNS to inform waterway stakeholders of the value of the system

and the loss of economic activities if the MKARNS does not continue to be operational. Our study considers economic impacts from 1) Hydropower Energy Generation, 2) USACE O&M Expenditures, 3) Private Sector Investment Expenditures, 4) Port In 2012, it was discovered that roughly 4 miles of Activities, 5) Shippers' Activities, 6) Transportation Cost Savings, and 7) Recreation Benefits.

> We combined our analysis with a 2014 Oklahoma Department of Transportation study led by Dr. Dennis Robinson of University of Arkansas-Little Rock and found that that the total economic impacts of the MKARNS nationwide are \$8.5 billion in sales, \$4.3 billion in gross domestic product (GDP), and \$2.5 billion in labor income. In addition, 55,872 jobs are created due to the activities related to the MKARNS. Port Activities are the largest component of the total economic impacts of the MKARNS followed by Shippers' Activities and Transportation Cost Savings. The economic impacts associated with the Arkansas segment of the MKARNS on the Arkansas study region are \$1.6 billion in sales, \$766 million in GDP, \$517 million in labor income, and 18,715 jobs. We also studied the economic impacts of the MKARNS Arkansas and Oklahoma segments nationwide and find that the MKARNS Arkansas segment has slightly greater economic impacts than the MKARNS Oklahoma segment in Sales impacts (\$4.7 billion and \$4.1 billion respectively) and GDP impacts (\$2.4 billion and \$2 billion respectively).



## SPTC RESEARCH PROJECTS

The University of Oklahoma (OU) is leading the Southern Plains Transportation Center (SPTC), a Regional University Transportation Center (UTC) that has been funded by a \$5.2 million grant awarded by the U.S. Department of Transportation. In addition to OU, the Southern Plains Transportation Center consortium includes Oklahoma State University, Langston University, University of Arkansas, the University of New Mexico, Louisiana Tech University, the University of Texas at El Paso, and Texas Tech University.



### **EVALUATION OF SURFACE TREATMENTS TO** MITIGATE ALKALI-SILICA REACTION

Micah Hale, Ph.D., P.E. University of Arkansas

through two phases of research. The first phase will relative humidity.

monitor the expansion due to ASR of an existing barrier wall on I-49 in Northwest Arkansas. The barrier wall has been instrumented so that expansion and relative humidity can be monitored. Sections of the wall have been treated with silane; however Alkali-silica reaction (ASR) is the most common form additional treatments (dosage rate and frequency) of alkali-aggregate reaction and has become a will be continued over the duration of the project. problem in concrete structures throughout the The picture below shows the effectiveness of the world. Current methods of preventing ASR involve silane when compared to the control section of the months to determine the potential reactivity of wall that has not been treated. In the laboratory, aggregates, and years to verify the results of field exposure blocks containing reactive silica have accelerated testing. These methods prevent ASR been cast. Each block was instrumented so that from occurring. This research program focuses on expansion and relative humidity can be monitored. mitigating ASR once it has occurred. The project These blocks were also treated with silane and other examines using silane and other sealers to mitigate sealers to determine the most effective treatment ASR in concrete structures. This will be achieved that can mitigate ASR expansion by reducing internal



## IMPACT OF EXTREME SUMMER TEMPERATURES ON **BRIDGE STRUCTURES**

Micah Hale, Ph.D., P.E. University of Arkansas Royce W. Floyd, Ph.D. University of Oklahoma

were placed in Norman, Oklahoma. An additional capabilities of the method. Type V girder was cast in Fayetteville, AR. The temperatures of these girders will be monitored for EVALUATION AND REPAIR OF EXISTING BRIDGES IN months while constantly exposed environmental conditions. Using internal and external Royce Floyd, Ph.D. thermocouples, temperature readings were collected University of Oklahoma at 29 locations throughout the cross section. The Gary Prinz, Ph.D., P.E. ends of each beam were insulated to prevent heat University of Arkansas loss. Environmental data was collected concurrently to analyze impacts of factors such as daily The goal of this project is to increase the longevity of temperature range and wind speed. Data collected existing estimating thermal gradients.

### DEVELOPMENT OF THE MASW METHOD FOR **PAVEMENT EVALUATION**

Clinton Wood, Ph.D. University of Arkansas

pavements and determine the optimum testing array of steel bridge geometries.

parameters (sensor spacing, source offset, source type, etc) for the each pavement type. Testing has also started to determine the horizontal resolution of the MASW method for both Rayleigh and love waves. Tests are being conducted on concrete samples and full size pavement sections to determine if distress due to alkali-silica reaction (ASR) can be detected During the first task of this study, four full-scale using the MASW method. Preliminary results indicate segments of AASHTO I-beam girders were fabricated. that the MASW method is capable of detecting the Two Type II and two Type IV girders were cast. Two damage due to ASR, but further testing is being girders were placed in Fayetteville, Arkansas, and two conducted to determine the overall resolution

## to EXTREME ENVIRONMENTS

structures through from the study will be used to determine the comprehensive strategies for evaluation and resilient accuracy of the AASHTO prediction models for repair of prestressed concrete and steel bridge girders subjected to extreme environments. For concrete bridges, the effect of end region steel corrosion on girder capacity is examined, with the objectives of producing rating procedures related to corrosion level and repair designs incorporating residual strength. For steel bridges, innovative corrosion resistant fatigue retrofits are explored, to Infrastructure deterioration is a major issue for protect against environmental extremes and extend transportation infrastructure in the southern plains bridge fatigue life under increased levels of freight/ region and around the nation. Delamination, cracking, truck traffic. The study has identified multi-girder and many other failure modes in bridge decks and systems as the most prevalent steel bridge pavement systems are a daily issue in the constant construction type within the southern plains region. maintenance of transportation systems. The extreme Detailed finite element simulations, having modeling weather across the nation further exasperates the techniques validated through bridge measurements, problem of failing infrastructure by increasing the indicate that the partial-depth cross-frame-to-girder wear and tear on transportation systems through attachments within these multi-girder systems are more frequent freeze-thaw cycles and larger the most fatigue critical regions. Pre-stressed carbon temperature swings. This project explores the use of fiber fatigue retrofits having specially tuned prethe Multi-Channel Analysis of Surface Waves as a NDT stressed levels are currently under development to method developed as an improvement to the ensure infinite fatigue life within the connection Spectral Analysis of Surface Waves method for regions. The expected result is a cost-effective and characterization of pavements. Currently, the project corrosion resistant "bridge band-aid" method that has completed testing on asphalt and concrete can be applied to mitigate fatigue cracks in a wide

## **CENTER FOR TRAINING TRANSPORTATION PROFESSIONALS**




Left to Right—Mary Fleck, Najma Alam, Frances Griffith, Stacy Williams, Roselie Conley, and Diane Allen

The Center for Training Transportation Professionals (CTTP) has again been hard at work this year, offering 23 courses and certifying 333 technicians! Primary courses offered include Basic Aggregates, Concrete Field Testing, Hot Mix Asphalt, Soils, and Concrete Strength Testing. The National Pollutant Discharge Elimination System (NPDES) course has also been in demand. In May 2015, the pilot offering of the Inertial Profiling Systems Certification was held in Pine Bluff, Arkansas, and 7 technicians received certification. This course includes an online training module and one-day testing, including a written exam and performance exams in which technicians use inertial profiling equipment to determine profiles and smoothness measurements of asphalt and concrete sections of a test track.

Other types of online training offerings have increased this year as well, with refresher training now available in Basic Aggregates, Concrete Field Testing, Basic Math for Transportation, and basic math modules relating specifically to Asphalt, Concrete, and Soils testing. For Concrete Field Testing, the online training has been used as part of the newly offered 'Test Only' option, in which students review materials online, take an online quiz, and then attend a one-day testing session in which they complete both written and performance exams.

CTTP continues to be actively engaged in the Technology Transfer program, offering courses in Asphalt Pavement Maintenance, Stormwater Management, Basic Pavement Management, and Roadway Safety Enhancements. CTTP also received a grant to develop additional training, entitled 'Low Cost Safety Solutions for Local Agencies', which was offered as multiple classroom instructor-led sessions, and as a two-part webinar. Additional work has been done to assist counties and cities with the implementation of pavement management systems. This work led to the development of a 'hybrid' chip seal treatment, which has been used in a pilot project in Sebastian County. Finally, the ROADS Scholar Program continues to grow, and the first group of graduates will be recognized at the upcoming fall meeting of the Arkansas Association of County Judges.

## **EISENHOWER GRADUATE FELLOWSHIP RECIPIENTS**





Pictured left to right, Joseph Daniels and Ryan Hagedorn have been selected to receive prestigious 2015 Dwight David Eisenhower Graduate Fellowships. The objective of the Dwight David Eisenhower Transportation Fellowship Program (DDETFP) is to attract qualified students to the field of transportation and research, and advance transportation workforce development. DDETFP awards fellowships to students pursuing degrees in transportation-related disciplines. This program advances the transportation workforce by attracting the brightest minds to the field through education, research, and workforce development. The DDETFP encompasses

all modes of transportation and is administered by the Universities and Grants Programs, an intermodal, congressionally mandated program originally authorized by the Intermodal Surface Transportation Efficiency Act (ISTEA) of 1991 for \$2 million annually. Daniels is pursuing his Ph.D. degree in civil engineering, and Hagedorn is pursuing his M.S. degree in civil engineering at the University of Arkansas.

## ARKANSAS GOOD ROADS SCHOLARSHIPS

Five undergraduates from the University of Arkansas Department of Civil Engineering have received engineering scholarships from the Arkansas Good Roads Transportation Council for the 2015-16 academic year. The 2015-16 Good Roads scholarship recipients are Bradley Bridges, William Caster, Tanner Clement, Kristen Haltom, and Josilyn Mitchell.

The Council creates awareness of the many important benefits of improving roads, bridges, and other key transportation infrastructure in Arkansas by researching, evaluating and publicizing data focused on transportation issues. The organization grants scholarships to outstanding civil engineering students in their junior year or senior year of college. Recipients of the engineering scholarship commit to work in the transportation field in Arkansas for a minimum of one year after graduation.



Pictured above: Scott Bennett, Director of Arkansas State Highway and Transportation Department and Bradley Bridges, 2015-2016 Arkansas Good Roads Scholarship Recipient

## **JACK BUFFINGTON OUTSTANDING STUDENT POSTER AWARD**



Pictured from left to right; Heather Nachtmann, Richard Deschenes Jr., Kevin Hall, and Former Mack-Blackwell Director Jack Buffington.

In November 2014, Richard Deschenes, Jr. was awarded the 2014 Jack Buffington Outstanding Student Poster Award. Deschenes presented his poster on pavement Alkali-Silica reactions in Arkansas at the 2014 Mack-Blackwell Advisory Board Meeting and was selected by the MBTC Advisory Board. Deschenes is a civil engineering graduate student working under the supervision of Professor Micah Hale. His work is sponsored by the Arkansas State Highway and Transportation Department.

## TRANSPORTATION LEADERS OF THE 21ST CENTURY



Transportation Leaders of the 21st Century (TL21) is a student-led group funded under the Southern Plains Transportation Center. The University of Arkansas chapter was started in the fall of 2015 and has a blend of undergraduate and graduate students from both the civil engineering and industrial engineering departments. The thirteen new student members have expressed interest in performing outreach, meeting local and state leaders in transportation, performing a yearlong project that ties together transportation and leadership themes, hosting the SPTC student conference, and meeting for advanced learning in both transportation and leadership. During the fall semes-

ter, focus areas will be identified for completion during the spring. It is envisioned that this group will participate in regional collaborative activities. Civil engineering assistant professors Andrew Braham and Sarah Hernandez are the faculty advisors to TL21.

## **DAN FLOWERS DISTINGUISHED LECTURE SERIES**



November 6, 2014

Kenneth "Ned" Mitchell, Ph.D.

Research Civil Engineer
Coastal and Hydraulics Laboratory
U.S. Army Engineer Research and Development Center

Optimization Formulations and Strategies for Navigation Systems Operations and Maintenance

Pictured with Director Heather Nachtmann

April 24, 2015

Scott E. Bennett, P.E.

Director
Arkansas State Highway and Transportation Department

Arkansas Highways: The Good, The Bad, The Ugly
The Good: Numerous safety improvements, The Bad: Drivers
consumed 115 million fewer gallons of gas and diesel in 2014
than in 2007, and The Ugly: Continuing uncertainty of the
Federal Highway Trust Fund





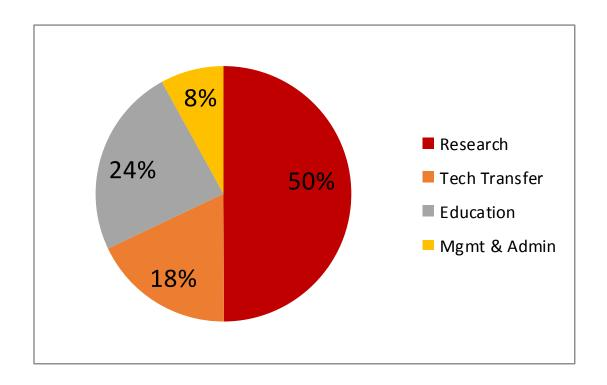
September 24, 2015

## **Evening with the Pros**

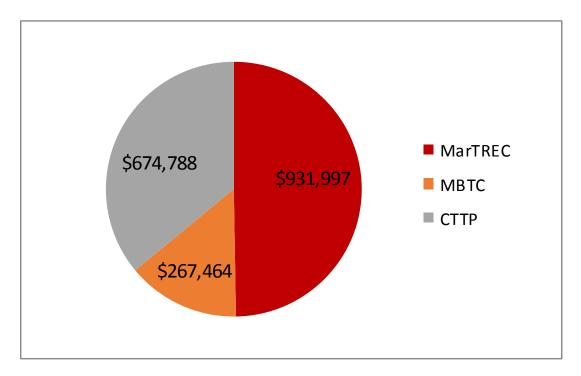
Haley Brightwell, a civil engineer with Wal-Mart, was joined by Charles Zimmerman, Wal-Mart's Vice-President of International Construction, to talk with civil engineering students about engineering careers in the business community. Brightwell and Zimmerman were members of an expert panel organized by the Arkansas Academy of Civil Engineering as part of its annual "An Evening with the Pros" careeradvising event.

## **MBTC FINANCIALS**

**Expenditure Activity Distribution** FY15 Expenditures = \$1,874,249



Center Expenditure Breakdown FY15 Expenditures = \$1,874,249



## **MarTREC OUTREACH**



In March 2015, MarTREC participated in "Dream BIG," an outreach program organized by the Volunteer Action Center at the University of Arkansas. Several University of Arkansas female engineering students and MarTREC Director Heather Nachmann volunteered during spring break to help others Dream BIG. The students led a hands on experiment and talked about engineering as a career choice with 40 middle school and high school girls from the Marvel-Elaine school district. The event was an opportunity to expose our youth to the engineering field. The program was partially sponsored by MarTREC.


The Mississippi Summer Transportation Institute (MSTI) was held at Jackson State University in Summer 2015 and introduced a diverse group of motivated precollege students to the transportation industry. The three-week residential program is an excellent learning opportunity. The program promotes interpersonal skills and exposes students to real-world transportation issues. Students participate in hands-on projects designed to improve their mathematical and scientific abilities as well as their leadership skills. This year we recruited thirty-two 9th -11th graders for the program.






LSU's College of Engineering, in partnership with the Gulf Coast Center, hosted two pre-engineering Summer 2015 camps for high-school students: REHAMS (Recruiting into Engineering High Achieving Multi-Cultural Students) sponsored by Shell Oil and Xcite! (eXploration Camp Inspiring Tomorrow's Engineers) sponsored by Fluor Corporation. Both camps provide students the opportunities to gain exposure to the engineering discipline. Activities included industry field trips to the Shell Oil Company refineries in Convent and Geismar and a "Rebuilding the City" New Orleans tour hosted by the USACE.

## **Martrec Student Achievements**



Kyle Griffith is the 2014 MarTREC Outstanding Student of the Year. The 24<sup>th</sup> Annual Outstanding Student of the Year Awards ceremony took place as part of the Council of University Transportation Centers annual banquet on Saturday, January 10, 2015 during the 94th Annual TRB Meeting. Griffin was selected by the MarTREC consortium directors. He is pursuing his Ph.D. in urban studies with a focus on freight transportation planning and economic development at the University of New Orleans. A California native with cultural roots in the Caribbean, Griffin attended the University of Miami (FL) College of Engineering where he earned his Bachelor of Science degree in architectural engineering. He holds a Master of Science degree in civil engineering from Drexel University in Philadelphia, PA.



Jackson State University civil engineering senior student Ivy Riley attended the 2015 TRB annual meeting. Riley presented a poster paper "Analysis of Vessel Travel Times and River Stages" at the meeting. Automatic Identification System (AIS) data were used to analyze factors that affect vessel navigation as water levels fluctuate along major rivers in the United States. The paper was based on her research project supported jointly by the summer internship program at the Army's Engineer Research and Development Center in Vicksburg, MS, TRB's Minority Research Fellow program, and MarTREC. Riley is the 2015 TRB Minority Research Fellow for JSU.




Dr. Scott Parr moved onto the next chapter in his career in August 2015, joining the faculty of the Fullerton Department of Civil and Environmental Engineering at California State University as an assistant professor. Parr served as the Associate Director of Research for the LSU Gulf Coast Center for Evacuation and Transportation Resiliency and was actively involved with the administration of LSU's MarTREC program. He received his Doctorate degree in Civil Engineering from LSU in 2014 with a focus in transportation and emergency management. Parr's research focuses on emergency transportation operations, first responder safety, and resilient community planning.

## **MarTREC EDUCATION**

The Louisiana Board of Regents has approved a new executive format Master of Science in Transportation (MST) degree program at the University of New Orleans, making it the first degree of its kind in the State of Louisiana. The new MST program, launched in the fall semester of 2015, is one of the first in the U.S. that trains students in multimodal freight and passenger transportation systems, so they can create the "most technically advanced, secure, efficient, accessible, competitive, dynamic and environmentally responsible systems for moving goods and people."



The new MST program is designed for traditional students and working professionals seeking career advancement or a specialized career in transportation planning or administration and is offered in a hybrid online and on-campus format that provides students with the flexibility of an online program and the benefits of concentrated on-campus meetings that will allow students to build a professional network with classmates, instructors and industry-affiliated partners. The program is housed in the Merritt C. Becker Jr. UNO Transportation Institute (UNOTI), a federally-designated University Transportation Center. Additional information about the degree program can be obtained from Associate Director of Transportation Studies Ms. Carol Short at cshort2@uno.edu or http://www.uno.edu/cola/planning-and-urban-studies/transportationmaster.aspx.



MarTREC researchers made 30 conference presentations related to MarTREC this year!

MarTREC Director Heather Nachtmann presented to the U.S. Army Board on Coastal Engineering Research at the 92<sup>nd</sup> Coastal Engineering Research Board Meeting in Galveston Island, Texas on September 1, 2015. The Board functions to review programs relating to coastal engineering research and development and to recommend new research areas. Board members include Deputy Commanding General for Civil and Emergency Operations MG Donald E. Jackson, North Atlantic Division Commander COL William H. Graham, South Atlantic Commander BG Clarence D. Turner, South Pacific Commander BG Richard M. Toy, Vice President of Great Lakes Dredge and Dock Company Mr. William H. Hanson, and U.S. Naval



Academy Professor of Ocean Engineering Dr. David L. Kriebel. Nachtmann presented her dredge scheduling research that was conducted with University of Arkansas Associate Professor Dr. Chase Rainwater and MarTREC Advisory Board Member Dr. Ned Mitchell. They developed a software that informs more efficient scheduling of dredge resources under current operational restrictions and offers quantitative evidence to support the productivity gains that can be realized with less restrictive environmental windows and was implemented during USACE dredge planning on the West Coast.



The National Waterways Conference held their 55th Annual Meeting on September 16-18, 2015 in Little Rock, Arkansas. The conference, partially sponsored by MarTREC, was located alongside the Arkansas River portion of the MKARNS. With 1800 miles of navigable waterways along five rivers, Arkansas is third in the nation in the number of inland waterway miles. The MKARNS' head of navigation is the Nation's easternmost inland port. The MKARNS has been upgraded from connector to corridor as part of America's Marine Highway Program.

Pictured left to right: MarTREC Advisory Board Member and Executive Director of Arkansas Waterways Commission Gene Higginbotham and USACE Little Rock Commander and District Engineer Colonel Courtney W. Paul serve on a panel for "Reaping the Multiple Benefits of the Arkansas Waterways."



## MarTREC TECHNOLOGY TRANSFER



The University of New Orleans hosted the inaugural Port of New Orleans Maritime Workforce Summit on October 8, 2014. The Maritime Workforce Summit served as an annual informational forum for the New Orleans region to gain awareness about international commerce on the Mississippi River and facilitate discussion among community stakeholders on how to prepare a young, skilled workforce for the growing maritime-related job opportunities in the region. Transportation, trade, and logistics is a foundational cluster in Greater New Orleans. The five ports along the Lower Mississippi River make up the world's largest port complex with 500 million tons of cargo moved along the river. The Port of New Orleans contributes 165,000 jobs statewide and 380,000 jobs nationally.

MarTREC Director Heather Nachtmann delivered an invited talk at the 2014 UTC Spotlight Conference on December 9, 2014. Nachtmann described future maritime challenges and identified opportunities to engage the research community to help address these challenges. Discussion topics included how waterborne freight directly and indirectly supports U.S. economic growth by contributing to economic value, earnings, and employment, opportunities in maritime multiagency engagement in projects and programs, how individualized agency budgets may hinder funding related to system performance, and Panama Canal expansion opportunities for coastal and inland ports.





On April 8, 2015, Dr. Brian Wolshon, one of the leading experts in America on evacuation planning, presented in Sydney, Australia. Wolshon, Professor in the Department of Civil and Environmental Engineering at Louisiana State University and MarTREC Site Director, has conducted numerous studies on evacuation. Professor Wolshon's presentation highlighted a recent U.S. DOT supported project that applied the state-of-the-art traffic simulation modeling for future evacuation plan assessment and improvement. As part of this work, a regional multimodal model for the southeast Louisiana highway network was developed to replicate the temporal and spatial travel movements of metropolitan New Orleans prior to Hurricane Katrina in 2005.

## **Evaluating Coastal and River Valley Communities Evacuation Network Performance Using Macroscopic Productivity**

Brain Wolshon, Ph.D., P.E., PTOE Louisiana State University

The ever-increasing processing speed computational power of computers and simulation Brain Wolshon, Ph.D., P.E., PTOE systems has led to correspondingly larger, more Louisiana State University sophisticated representations of evacuation traffic processes. Today, micro-level analyses can be Coastal communities are vulnerable to disruptions in conducted for megaregion-level evacuations spanning multiple states over several to their susceptibility to flooding and storm surge days and include the intermodal exchange of events. Fueling station design criteria do not change evacuees, millions of vehicles, and thousands of miles in coastal communities and supply chains rely on road of roadway. The goal of this research is to quantify networks that lack the redundancy present in more and describe the operational conditions of evacuation inland areas. This study will examine fuel distribution traffic "network productivity." The concepts suggest disruptions from past storms and the time for that maximum production and therefore trip restoration of fuel availability after coastal hazard completion, is realized when the network achieves events. Causes and mitigation of damaged fuel the highest rate of vehicles-miles traveled in a time networks will be determined, and new designs and interval. This would suggest network productivity can methods will be proposed to minimize disruption be maximized on a macroscopic scale as a function of during coastal hazards. demand. The research objective is to better

understand evacuation productivity of coastal and River Valley communities to assist in the planning, mitigation, response, and recovery of these areas from disasters.

## **Vulnerability of Fuel Distribution Systems to Hazards** and in Coastal Communities

hurricane fuel availability for their transportation networks due




Photo courtesy of AHTD



Photo courtesy of AHTD

Louisiana and natural gas in the United States during heavy industry near coastal areas and major rivers summer 2015.

and near port facilities. The study will quantify and

LNG is causing an industrial revolution throughout Louisiana, specifically in the chemical, fertilizer, and paper industries. One concentration of new and/or expanded industrial activity is along the Mississippi River between New Orleans and Baton Rouge. Over \$80B is currently being invested in plant expansions and new builds within this corridor along both banks of the river. Another nexus of LNG as an export commodity is primarily concentrated along the Gulf Coast in the extreme western part of the State along Sabine Pass, south of Lake Charles.

## LIVABILITY AND EMERGENCY MANAGEMENT OF COASTAL AND RIVER VALLEY COMMUNITIES

# National Inventory and Analysis of Transit Oriented Development in Proximity to Coasts and Port Facilities

John L. Renne, Ph.D., AICP University of New Orleans

There is often a tension between the development of mixed-use transit oriented developments (TODs) and

heavy industry near coastal areas and major rivers and near port facilities. The study will quantify and examine the number of jobs and residents in station areas near costal areas, major rivers, and near port facilities across the United States. The study will also forecast future development and job potential of underbuilt station areas, which could become TODs over the next several decades. The study will identify the number and type of jobs located in all types of stations and compare and contrast by typology. Some of the overall findings are:

#### Stations near coastlines

- 197 are within ½ mile of coastline (4.5%)
- 409 are within 1 mile of coastline (9.3%)
- 1169 are within 3 miles of coastline (26.6%)

#### Stations near rivers

- 229 are within ½ mile of a major river (5.2%)
- 543 are within 1 mile of a major river (12.3%)
- 879 are within 3 miles of a major river (20.0%)

#### Stations near ports

- 27 are within ½ mile of a major port (0.6%)
- 250 are within 1 mile of a major port (5.7%)
- 954 are within 3 miles of a major port (21.7%).



Photo courtesy of AHTD

## In-Situ Monitoring and Assessment of Post Barge-**Bridge Collision Damage for Minimizing Traffic Delay** and Detour

Wei Zheng, Ph.D., P.E. Jackson State University

This project consists of two main tasks. The first task involves optimization of sensor deployment, and the second task develops an efficient approach to promptly assessing barge-bridge collision damage. We have worked on the second task by proposing a novel probabilistic framework based on Bayesian probabilistic inference and machine learning. The trained models are used to expeditiously predict the probability of collision damage. To numerically evaluate the effectiveness of the proposed framework, the finite element model of a prototype nine-span concrete bridge over major navigation waterways has been established in Sap 2000/Bridge 14 (CSi Bridge SAP2000). Collision accidents with different damage degrees were simulated assigning reasonable reduction factors of elastic modulus to the collision damage sub-regions. Modal analysis was performed on the damaged and UNO's Transportation Institute (UNOTI) has been undamaged bridge models to obtain the simulated installment and maintenance.

## **Exploration of Novel Multifunctional Open Graded Friction Courses for In-situ Highway Runoff Treatment**

Yadong Li, Ph.D. Lin Li, Ph.D. Jackson State University

The objective of this study is to explore a novel material that can be used to effectively remove heavy metals from highway runoffs. The focus heavy metals are copper (Cu) and zinc (Zn), which have been identified as the major inorganic contaminants in highway storm water runoffs. The method to achieve the objective is to use permeable frictional courses (PFC) with carefully selected additives to absorb the heavy metals from the runoffs. Ten different additives have been tested on their absorption capabilities for Cu and Zn. As a result, two types of the additives have been chosen to be used in making PFC for further study. These two types of additives are Granular Bentonite produced by Texas Sodium Bentonite and Sodium Bentonite by Charles B. Chrystal Co., Inc. These samples have been tested for permeability, air voids, and unconfined compressive strength, and results all meet the property requirements of typical PFC payments. We are ready to move to next stage of the study, which is to produce PFC samples containing the selected additives and to test the removals of the heavy metal Cu and Zn from simulated highway runoff water by PFC samples.

## LNG Bunkering for Marine Vessels at the Port of **New Orleans: Siting and Facility Components**

Bethany Stich, Ph.D. James R. Amdal, Sr.

**University of New Orleans** 

investigating various aspects of Liquefied Natural Gas responses as training dataset and testing data. In (LNG) for almost 18 months. We have looked at LNG total, there are 40 training and 40 testing data as a marine fuel and options for LNG bunkering and obtained from the simulation. We are now have assessed the state of LNG within Louisiana as a concentrating upon the optimization study of sensor vessel fuel, as an industrial feedstock and as an deployment that can efficiently capture effective export commodity with its attendant infrastructure. A information on collision damages with minimum recent paper submitted to the Transportation sensors. This study could significantly reduce the Research Board (TRB) by UNOTI investigates the number of acceleration sensors as well as cost of their status of various LNG projects within the State of



Photo courtesy of AHTD

concerning when dredging can take place due to Rapid and Non-Destructive Assessment of Levees for migration patterns of turtles, birds, fish, and other Strength and Liquefaction Resistance wildlife, dredge equipment resource availability, and Clinton Wood, Ph.D. varying equipment productivity rates that affect Michelle Bernhardt, Ph.D. project completion times. Building on previous University of Arkansas research with the USACE, this project has already been successful in applying recently developed The goal of this research is to develop a rapid, nonoptimization tools to scheduling comprehensive sensitivity analysis regarding the probabilistic framework that can be used to impact of varying dredge job sizes, available dredge proactively evaluate levees. A series of geophysical the size of equipment and windows. Beyond sensitivity analysis, this project has accurate and efficient methods and the best expanded optimization tools to allow for multiple parameters for detecting various features or defects dredge resources to work on a single job, resources within levees. A comprehensive literature review has that dredge in non-consecutive intervals and been compiled which identified main levee failure environmental windows to be enforced in a dredge- mechanisms, the corresponding defects associated specific fashion. The next phase of this research looks with these failures, and the non-destructive to enhance the capabilities of these tools to allow for geophysical methods that have been used to evaluate large-scale planning to take place at the USACE levee conditions or detect defects in the levee or system level.



provide destructive geophysical testing program environmental field trials will be conducted to determine the most foundation soil. A portion of this literature and data gathering process is still being conducted through collaborations with the USACE to obtain additional information regarding previous trials and potential use of equipment currently unavailable to the PIs. The research team is also working with the USACE as a part of Task 2 to identify levees that are suitable for the pilot study and those which could benefit from non-destructive testing during the main study. The levees will be chosen based on the availability of data from traditional geotechnical tests including cone penetration test and standard penetration test borings so that results from the geophysical tests can be compared and/or calibrated against the more traditional geotechnical tests used in design.

## **Economic Impacts of Lock Usage and Unavailability** Justin R. Chimka, Ph.D.

University of Arkansas

for transportation policy decisions, and national naïve minimize distance approach. This project is economic benefits of maritime transport necessitate extending our earlier work through CPTAP model improving inland waterways infrastructure. Proposed enhancement, expanded application, and improved work includes consolidating and learning from Lock solution approach development. The overall research Use, Performance, and Characteristics data collected objective is to provide timely knowledge and by the U.S. Army Corps of Engineers (USACE). The awareness of what cargoes should be prioritized for objective is to estimate statistical models of annual offloading during disruption response and what tons locked by commodity group and lock, as a infrastructure exhibits low resiliency in terms of function of lock usage and unavailability, to discover modal capacity to potential attacks or natural knowledge of relationships between disruption and economic consequences. research will estimate annual tons locked by approach to CPTAP to provide real-time decision commodity group and lock, as a function of lock support for disruption response stakeholders to usage and unavailability. Estimation would require minimize the total value loss of cargo disruptions on consolidation and statistical models of Lock Use, the inland waterways. Performance, and Characteristics published by the USACE Navigation Data Center. Results will include effects of lock usage and unavailability on tons locked commodity group. Initially we analyzed commodity groups within Mississippi waterway locks. We handle missing data by fitting statistical models a) with and without years 1993-1999 and b) with and without scheduled and unscheduled unavailabilities. For each of nine commodity groups, we began with six candidate models and sought to either eliminate lock usage and unavailability variables or use them to separate the data into clusters. We are currently diagnosing final statistical models of commodity groups and searching for consistent results.

## **Supporting Secure and Resilient Inland Waterways**

Heather Nachtmann, Ph.D. Justin Chimka, Ph.D. University of Arkansas

To mitigate inland waterway disruption impacts, we developed the cargo prioritization and terminal allocation problem (CPTAP) to minimize the total value loss of disrupted barge cargoes. CPTAP is formulated as a nonlinear binary integer program, and problems of realistic size can be efficiently and effectively solved with a heuristic approach. The final

solution identifies an accessible alternative terminal for each disrupted barge and the prioritized offload turn that each barge takes at its assigned terminal. Implementation of CPTAP results in reduced cargo Freight statistics should provide an objective baseline value loss and response time when compared to a system disasters against inland waterway transportation This systems. Ongoing work is enhancing the optimization

### **BUILDING RESILIENT AND SUSTAINABLE MULTIMODAL INFRASTRUCTURE**

## **Optimal Dredge Fleet Scheduling within Environmental Work Windows**

Chase Rainwater, Ph.D. Heather Nachtmann, Ph.D. University of Arkansas

The USACE annually dredges hundreds of navigation projects through its fleet of government dredges and individual contracts with private industry. This project seeks to examine the decision of allocating dredge resources to projects system-wide under necessary constraints including environmental restrictions



## **ONGOING MarTREC RESEARCH PROJECTS**

## **MARITIME AND MULTIMODAL** LOGISTICS MANAGEMENT

## **Dynamic Decision Modeling for Inland Waterway Disruptions**

Shengfan Zhang, Ph.D. Heather Nachtmann, Ph.D. University of Arkansas

The inland waterway system is a major component of the U.S. transportation system. Disruption on the inland waterway system can have widespread and economic and societal impacts, their consequences can be significant. However, the Efficient Dredging Strategies for Improving uncertainty associated with the disruptive events Transportation Infrastructure Resilience such as extreme weather conditions have made it Kelly Sullivan, Ph.D. difficult to determine whether it is optimal to stay on University of Arkansas the water and wait for the locked traffic to clear or if transportation. The goal of this research is to system is dependent upon highly random processes facilitate decision making in the event of inland including weather, shoaling, and lock degradation. disruptions considering associated with the disruptive events. We collected large ships, forcing distributors to either rely on and studied various reports on lock and dam closure, other, more expensive, transportation modes to duration of disruptions, and their impacts on different satisfy their transportation needs, or take action to stakeholders and developed a Markov decision restore waterway navigability. This project, which process model to decide whether it is optimal to seeks to determine efficient uses of maintenance unload and change transportation mode or stay on dollars, is developing mathematical modeling the water from a barge owner perspective. The model approaches to explore cost-efficient maintenance aims to find the optimal decision in the event of a strategies weather-related disruption to minimize the barge infrastructure against the possible impacts of owner's loss, incorporating the uncertainty associated shoaling, weather events, and lock degradation. The with reopening the waterway and incoming traffic as research objectives are: 1) to develop mathematical well as potential risk of accidents and congestion on models to assess the cost (to distributors using the the waterway.





is more economical to redirect to land The viability of the inland marine transportation uncertainty These processes can render waterways impassable to for hardening inland waterway inland waterway system) of transporting multiple products from origin(s) to destination(s) when the channel depths of all waterway segments are fixed, 2) to develop a static (i.e., not evolving over time) model for selecting maintenance projects with the aim of answering the following question: Given resource limitations what we know about current channel depths, which subset of dredge projects should be executed in the present, and 3) extend the models of the previous objective to schedule maintenance projects dynamically over time as new information about hydrologic conditions becomes known.

road signs, which will impact safe driving. The final could improve evacuation performance. report presents the results of a recent study that tested road sign interpretation tasks among groups of Regional Economic Impact Study of the McClellanhealthy and poststroke older drivers to assess the Kerr Arkansas River Navigation System effects of poststroke aphasia on driving. The results Heather Nachtmann, Ph.D. showed that aphasia significantly impacted accuracy University of Arkansas and response time of road sign interpretation. More April 2014 - August 2015 importantly, however, as language and symbol complexity increased on road signs, the aphasia-affected In this research funded by the Arkansas State Highdrivers performed with less accuracy and required way and Transportation Department as a MarTREC more time. Although poststroke aphasia has not been match project, we implemented a multiregional sotaken into account in most stroke-related driving re- cial accounting matrix framework to estimate the search, these findings suggest further research is economic impacts of the McClellan-Kerr Arkansas Rivwarranted and may have implications for the design er Navigation System (MKARNS) activities on the of road signs and healthcare professionals who make study regions of Arkansas, Oklahoma, Kansas, Misdecisions about when a PWA may safely return to souri, Texas, and the rest of the United States. Our driving.

## Model for Hurricane Evacuation of Mississippi Port Activities, 5) Shippers' Activities, 6) Transporta-**Coastal Region**

July 2014 - July 2015 Feng Wang, Ph.D., P.E. Jackson State University

tain improved traffic flow assignment with a minimi- domestic product (GDP), and \$2.5 billion in labor inzation of the total travel cost in a localized no-notice come. In addition, 55,872 jobs are created due to the evacuation network. In this study, we make the fol- activities related to the MKARNS. Port Activities are lowing observations: (1) numerical results show that the largest component of the total economic impacts the implementation of a gate control strategy that of the MKARNS followed by Shippers' Activities and increases the capacities of the inbound and outbound Transportation Cost Savings. links of the selected node(s) on the Protective Action Zones (PAZ) boundary and reduces the capacities of the inbound links to the non-gate nodes on the PAZ boundary could effectively decrease the total travel cost and reduce the degree of conflicts related to traffic movements and trip routes inside the network PAZ by guiding the evacuees to evacuate from the PAZ through the gate nodes on or near the PAZ boundary, (2) experimental results show that in a nonotice or short notice evacuation for a PAZ, in which node(s) on the boundary are selected for gate control impacts the evacuation performance, the number of nodes selected for a gating strategy may also impact the evacuation performance, and (3) traffic simulations of an evacuation scenario with a large scale net-

and interpret the words, symbols, and gestures on work show that applying the gate control strategy

study considers economic impacts from 1) Hydropower Energy Generation, 2) USACE O&M Expendi-Development of a Large-Scale Traffic Simulation tures, 3) Private Sector Investment Expenditures, 4) tion Cost Savings, and 7) Recreation Benefits. We combined our analysis with a 2014 Oklahoma Department of Transportation study led by Dr. Dennis Robinson of University of Arkansas - Little Rock and found that the total economic impacts of the MKARNS na-This study developed an optimization model to ob-tionwide are \$8.5 billion in sales, \$4.3 billion in gross



## **COMPLETED MarTREC RESEARCH PROJECTS**

## Multimodal Transport and TransLoad Facilities in Arkansas

July 2014 - December 2014 Justin R. Chimka, Ph.D. University of Arkansas

National priorities consist of "building a clean and efficient 21st century transportation sector," and multimodal transportation is one of five Transportation System Efficiency strategies at the U.S. Department of Energy. However, additional multimodal transport may require added transload facilities where freight is moved from truck to railcar or vice versa. Greater than 550 short line and regional railroads operating in 49 states account for almost 30% of the U.S. rail network. These small businesses compete and cooperate with trucking interests to costefficiently connect local economies with the larger Class I railroad system. With three Class I railroads and 24 short lines in Arkansas, the state may be poised to ease state highway congestion, safeguard the environment, and support local economies by adding transload facilities.

## Identifying High-Risk Roadways for Infrastructure Investment Using Naturalistic Driving Data

October 2013 - June 2015 Brian Wolshon, Ph.D., P.E., PTOE Louisiana State University

The state-of-the-practice for most municipal traffic agencies seeking to identify high-risk road segments has been to use prior crash history. While historic traffic crash data is recognized to be valuable in improving roadway safety, it relies on prior observation rather than future crash likelihood. Recently, however, researchers are developing predictive crash methods based on "abnormal driving events." These include abrupt and atypical vehicle movements thought to be indicative of crash avoidance maneuvers and/or near-crashes. Because these types of near-crash events occur far more frequent than actual crashes, it is hypothesized that they can be used as an indicator of high-risk locations and, even more valuably, to identify where crashes are likely to occur



in the future. The final report describes the results of research that used naturalistic driving data collected from global positioning system (GPS) sensors to locate high concentrations of abrupt and atypical vehicle movements in Baton Rouge, Louisiana based on vehicle acceleration and vehicle rate of change of acceleration (jerk). Statistical analyses revealed that clusters of high magnitude jerk events while decelerating were significantly correlated to long-term crash rates at these same locations. These significant and consistent relationships between jerks and crashes suggest that these events can be used as surrogate measures of safety and as a way of predicting safety problems before even a single crash has occurred.

# Road Sign Recognition during Computer Testing versus Driving Simulator Performance for Stroke and Stroke+Aphasia Groups

July 2014 - June 2015 Neila J. Donovan, Ph.D. Louisiana State University

Brain damage from stroke can affect physical mobility, sensorimotor, cognition, communication, visual perception, and visual processing which are all critical processes needed for driving. Currently, there is no consistent way to determine when a person can return to driving poststroke. Most driving studies exclude people with poststroke aphasia (PWA). However, aphasia may result in the inability to recognize



## Maritime Transportation Research & Education Center

#### **RESEARCH**

MarTREC conducts research activities in three research domains: 1) Maritime and Multimodal Logistics Management, 2) Building Resilient and Sustainable Multimodal Infrastructure, and 3) Livability and Emergency Management of Coastal and River Valley Communities.

#### **VISION**

MarTREC's theme is building economic competitiveness through efficient, resilient, and sustainable maritime and multimodal transportation systems. Our vision is to be recognized as the Nation's premier source for expertise on maritime and multimodal transportation research and education. Our MarTREC consortium was formed based on nationally-renowned expertise supporting the MarTREC theme, strategic location along a major navigable river or in a coastal area, and dedication to transferrable research and inclusive education and workforce development.

#### **CONSORTIUM**

Competitively funded in September 2013 through Map-21, the University of Arkansas, located in Fayetteville, AR, was awarded a Tier 1 Center entitled the Maritime Transportation Research & Education Center that focuses on building Economic Competitiveness. Our consortium consists of the University of Arkansas, Fayetteville, AR; Jackson State University (JSU), Jackson, MS; Louisiana State University, Baton Rouge, LA; and University of New Orleans, New Orleans, LA. JSU is a Minority Serving Institution and AR, LA, and MS are EPSCOR States collaborating to meet the EPSCOR goal of stimulating competitive research.



## MESSAGE FROM THE DIRECTOR



As you read this year's annual report, you will see that MarTREC, the Maritime Transportation Research and Education Center, had a productive year supporting the economic competitiveness of our Nation's maritime and multimodal transportation system. Sustaining network infrastructure and freight flow along our Nation's navigable waterways and amidst our ports is critical to reducing congestion on our roads and railways, supporting environmentally-friendly transportation systems, and building our national economy. This year the MarTREC consortium initiated a new Master of Science in Transportation degree, transferred research tools and knowledge into practice, and supported our future transportation workforce through development and outreach activities. I hope you will enjoy reading about our progress as much as our team of faculty, students, and transportation partners enjoyed contributing to it.

## **TABLE OF CONTENTS**

Message from the MarTREC Director	1
MarTREC Overview	2
Completed MarTREC Research Projects	3
Ongoing MarTREC Research Projects	5
MarTREC Technology Transfer	11
MarTREC Education	13
MarTREC Student Achievements	14
MarTREC Outreach	15



## **MarTREC STAFF**

Heather Nachtmann, Ph.D. University of Arkansas Director

Kevin D. Hall, Ph.D., P.E. University of Arkansas MBTC Executive Director

Amy M. Shell, M.S. University of Arkansas Center Coordinator

John L. Renne, Ph.D., AICP University of New Orleans Site Director

Feng Wang, Ph.D., P.E. Jackson State University Site Director

Brian Wolshon, Ph.D., P.E., PTOE Louisiana State University Site Director

## **CONTACT INFO**

4190 Bell Engineering Center University of Arkansas Fayetteville, Arkansas 72701

Phone: 479.575.6021 Email: martrec@uark.edu











Cover photo courtesy of AHTD



Maritime Transportation Research & Education Center

